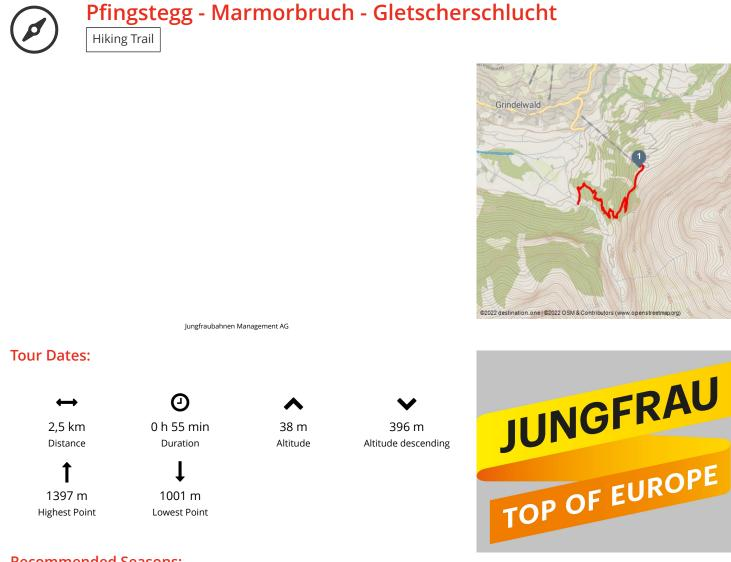
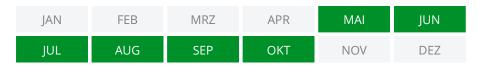
Willkommen in der Ferienregion Interlaken Welcome to the Holiday Region Interlaken Bienvenue dans la Région de Vacances Interlaken





Recommended Seasons:



Walk down into the valley - The Pfingstegg offers many different paths leading directly down to the valley. One route takes you past Marmorbruch, once Grindelwald's marble quarry, and further on to the Glacier Gorge. A visit to the Glacier Gorge is certainly worthwhile.

Startpoint: Grindelwald, Bergstation Pfingstegg

Ratings:

★★★☆☆ Panorama

Address:

3818 Grindelwald

Organisation:

Jungfraubahnen Management AG https://www.jungfrau.ch/



Willkommen in der Ferienregion Interlaken Welcome to the Holiday Region Interlaken Bienvenue dans la Région de Vacances Interlaken

Directions:

Pfingstegg - Wysseflüö - Marmorbruch - Gletscherschlucht

Equipent:

Normal hiking equipment, hiking boots with good treads.

Getting There:

Via Bern or Lucerne to Interlaken. Or from the south, via the Grimsel Pass (summer only) or the Simplon Pass and the Lötschberg car-transport train to Interlaken. Then follow the signs to Grindelwald.

Parking:

In Grindelwald there are two public car parks with covered spaces to choose from: Eiger+ multi-storey car park (252 spaces) and Sportzentrum multi-storey car park (160 spaces). Uncovered parking spaces are available throughout the village.

Public Transit:

Via Bern or Lucerne to Interlaken Ost. Change to the Bernese Oberland Railway to Grindelwald. From there, take a local bus towards Gletscherschlucht to the Pfingsteggbahn stop.

Additional Information:

Hike 27

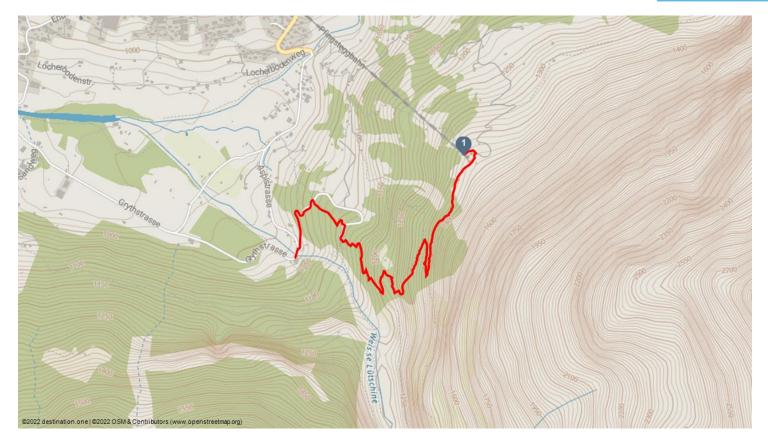
(in the printed summer panoramic map of the Jungfrau Railways)



interlaken

Source: outdooractive.com ID: oaTour_23429673 Last changed on 01.03.2024, 18:08 Willkommen in der Ferienregion Interlaken Welcome to the Holiday Region Interlaken Bienvenue dans la Région de Vacances Interlaken





3/3