







Bergwerk.li - Tristan Mathys, Lenk-Bergbahnen

Tour Dates:

easy

→ 310 m Altitude descending Distance 1942 m

Highest Point

3,2 km

↓ 1637 m Lowest Point

Θ

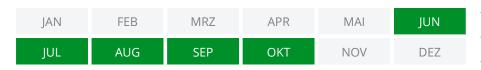
1 h 30 min

Duration

20 m

Altitude

Recommended Seasons:



Let's go and explore the world of marmots! It's not a strenuous hike, but an exciting and fun trail ideally suited for children of all ages and grown-ups alike. The trail goes from the Leiterli mountain station to the Stoss middle station and is suitable for 'off-road' buggies and strollers, too.

Murmeli Trail – Ingenious!

Let's set off on a journey of discovery to the world of marmots! This exciting and fun trail goes from the Leiterli mountain station to the Stoss middle station of the Betelberg gondola lift. Along the way you'll discover the marmots' burrows and 'bolt-holes' as well as some ingenious marmot dwellings near the walk-in cave. Test your balance skills on the wobbly footbridge and step onto the Murmeli scales to find out how many marmots you weigh. The trail takes you along a gently sloping track down to the idyllic little lake of Dufti-Seeli, where you'll also find a barbecue area. The last few metres down to the little lake can be covered by cable car, which is lots of aerial fun. Now, how well do you know your animal sounds and animal Wanderplaner der Berner Wanderwege

Ratings:

✿☆☆☆☆	Kondition
✿ ☆☆☆	technique
★★★★☆	Erlebnisqualität
★★★☆☆	Panorama

Address:

3775 Lenk

Author:

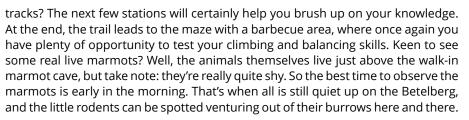
Markus Schluep

Organisation:

Berner Wanderwege https://www.bernerwanderwege.ch/

1/4

Interlaken Tourismus



Startpoint:

Betelberg/Leiterli mountain station

Destinationpoint:

Betelberg/Stoss middle station

Directions:

Betelberg/Leiterli - Mittelstation/Stoss

Safety Guidelines:

The themed trail follows signposted hiking category paths all the way.

Equipent:

Recommended gear: light trekking shoes, light rucksack, sunscreen, rain jacket, first-aid travel kit, light picnic, plenty of fluids, mobile phone.

Tip:

Suitable for children aged 3 to 12. Suitable for 'off-road' buggies and strollers. Restaurants at the start and finish of the trail, with a farmed mountain pasture along the way serving simple snacks and drinks. BBQ areas and play area towards the end of the trail.

Getting There:

Via Zweisimmen to Lenk up to the valley station of the Betelberg gondola lift. Car park at the valley station.

The mountain station of the gondola lift is the starting point for the trail. Make sure you check the gondola lift timetable!

Parking:

Plenty of free parking spaces at the valley station of the gondola lift.

Public Transit:

From Lenk railway station, walk or take the local bus (Iffigenalp) to the valley station of the Betelberg gondola lift. The mountain station of the gondola lift is the starting point for the trail. Make

sure you check the gondola lift timetable!



Source: outdooractive.com ID: oaTour_8878358 Last changed on 29.02.2024, 08:31



Interlaken Tourismus

Literature:

Gratis Broschüre "Wandern mit Kindern" - erhältlich bei den Berner Wanderwegen (info@beww.ch)

Maps:

Swisstopo Wanderkarte 263 T Wildstrubel 1:50'000

Additional Information:

Information: Lenk Bergbahnen, phone 033 736 30 30 or email info@lenkbergbahnen.ch www.lenkbergbahnen.ch For full details of the Murmeli Trail (German)



Lenk Bergbahnen



Bergwerk.li - Tristan Mathys, Lenk-Bergbahnen

Lenk Bergbahnen



-

Interlaken Tourismus

Thunersee – Brienzersee



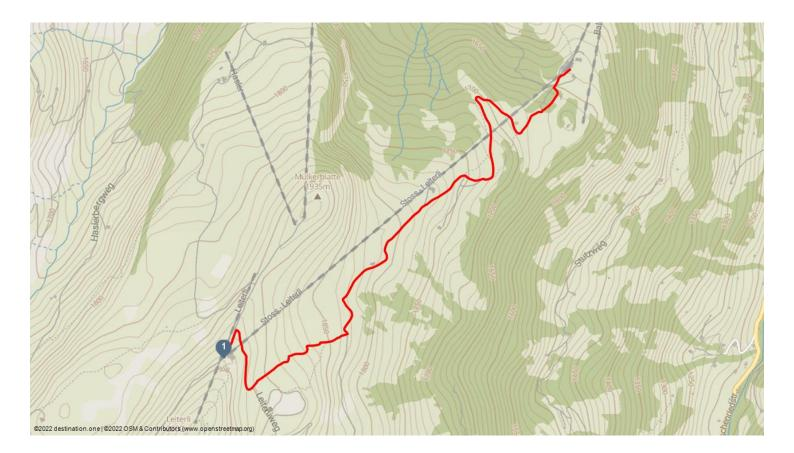
Bergwerk.li - Tristan Mathys, Lenk-Bergbahnen

Lenk Bergbahnen

Lenk Bergbahnen

Lenk-Bergbahnen

Lenk-Bergbahnen



Interlaken Tourismus

Thunersee – Brienzersee



4/4